



Wireline drawing

Location grid reference: 506488 E 112419 N Direction of view: 164° Horizontal field of view: 90° (cylindrical projection) Principal distance: 25.2km

Paper size: Corrected print image size: 820mm x 130mm
Principal distance: 522mm

841mm x 297mm (half A1) Camera:

Canon EOS 6D 50mm (Canon EF 50mm f/1.4) Lens: Camera height: 1.5m AGL Date and time: 28/08/2020 12:53

Development Parameters: Rampion Offshore Wind Farm: Rampion 2 Offshore Wind Farm:

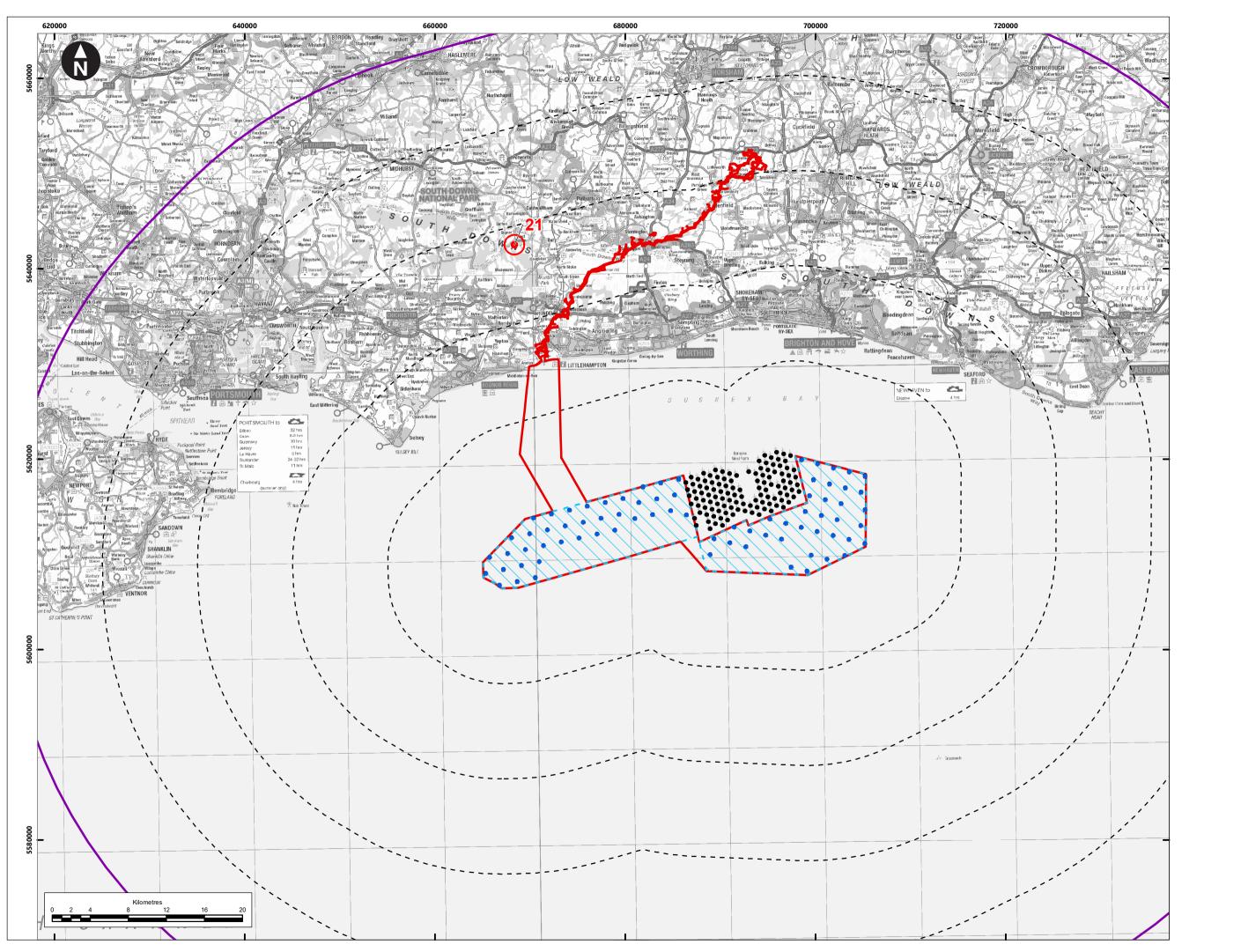
116 turbines at 140m blade tip height 75 turbines at 325m blade tip height

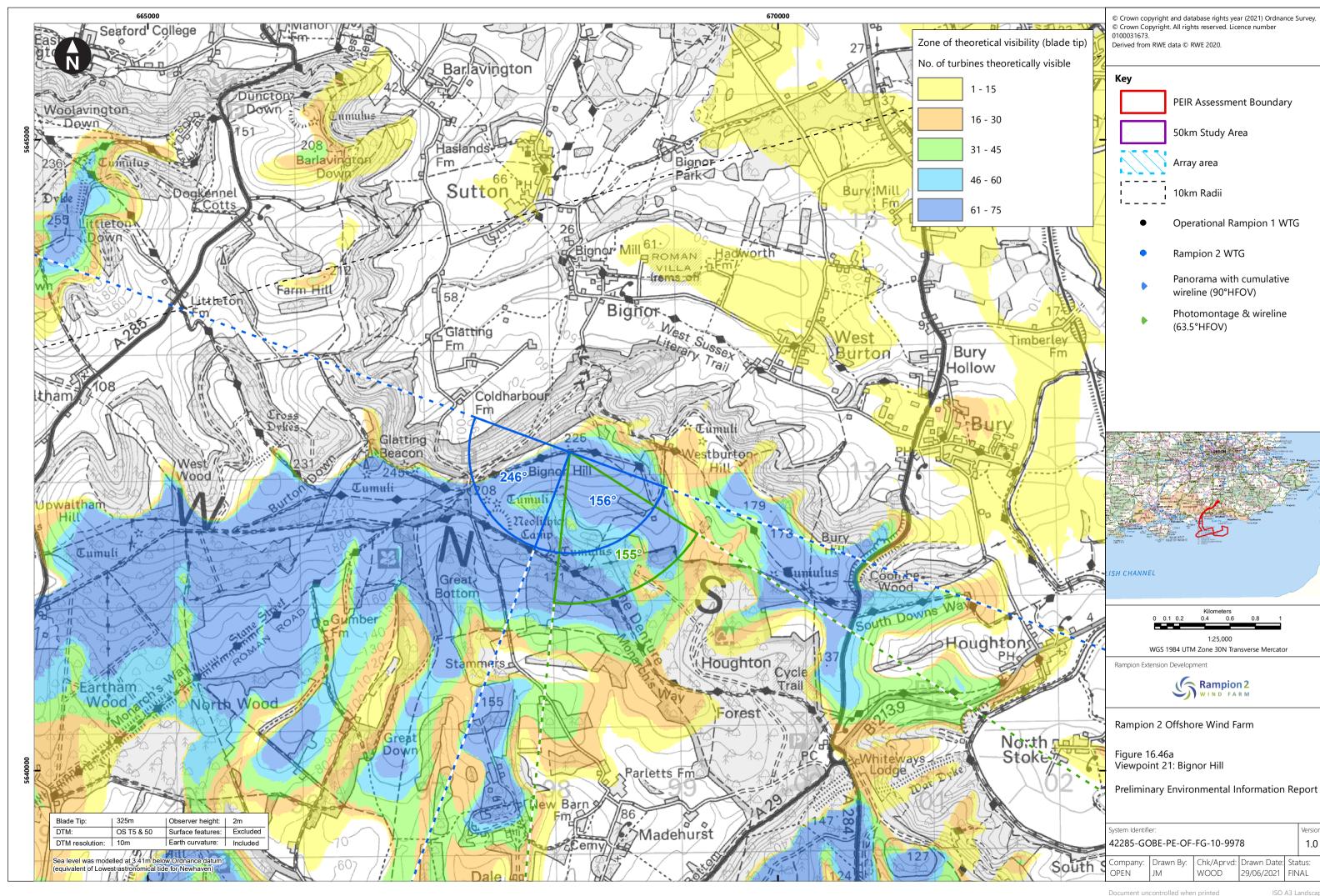
- Figure produced to accord with the Landscape Institute's Technical Guidance Note 6/19: Visual Representation of Development Proposals.
  © Crown copyright and database rights 2020 Ordnance Survey 0100031673.
  100% Enlargement
  TYPE 4 VISUALISATION

Company: OPEN Drawn date: 25/06/2021 Rampion 2
WIND FARM Drawn by: Status Chk/Aprvd: SM File: 191397\_RMP2\_SLVIA\_PEIR\_VP\_v5

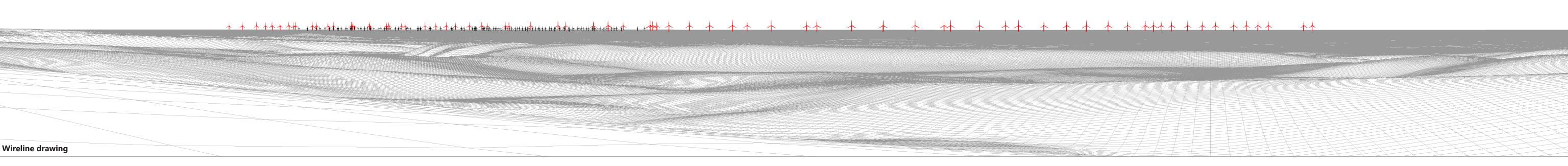
Figure: 16.45b

Viewpoint 20: Springhead Hill
Rampion 2 Offshore Wind Farm Preliminary Environmental Information Report









Location grid reference: 498150 E 113182 N Direction of view: 156° Horizontal field of view: 90° (cylindrical projection) Principal distance: 28.1km

Paper size:

Corrected print image size: 820mm x 130mm
Principal distance: 522mm

841mm x 297mm (half A1) Camera: Lens:

Canon EOS 6D 50mm (Canon EF 50mm f/1.4) Camera height: 1.5m AGL Date and time: 05/09/2020 10:30


Development Parameters: Rampion Offshore Wind Farm: Rampion 2 Offshore Wind Farm:

116 turbines at 140m blade tip height 75 turbines at 325m blade tip height

Figure produced to accord with the Landscape Institute's Technical Guidance Note 6/19: Visual Representation of Development Proposals.
© Crown copyright and database rights 2020 Ordnance Survey 0100031673.
100% Enlargement
TYPE 4 VISUALISATION

Company: OPEN Drawn date: 25/06/2021 Rampion 2
WIND FARM Chk/Aprvd: SM File: 191397\_RMP2\_SLVIA\_PEIR\_VP\_v5

Figure: 16.46b Viewpoint 21: Bignor Hill Rampion 2 Offshore Wind Farm Preliminary Environmental Information Report



Location grid reference: 498150 E 113182 N Paper size:
Direction of view: 246° Corrected print image size:
Horizontal field of view: 90° (cylindrical projection)
Distance: 28.1km

Paper size: 841mm x 297mm (half A1) Camera: Corrected print image size: 820mm x 130mm Lens: Principal distance: 522mm Camera height

1) Camera: Canon EOS 6D Lens: 50mm (Canon EF 50mm f/1.4) Camera height: 1.5m AGL Date and time: 05/09/2020 10:30

Development Parameters: Rampion Offshore Wind Farm: Rampion 2 Offshore Wind Farm:

116 turbines at 140m blade tip height 75 turbines at 325m blade tip height

- Figure produced to accord with the Landscape Institute's Technical Guidance Note 6/19: Visual Representation of Development Proposals.
  © Crown copyright and database rights 2020 Ordnance Survey 0100031673.
  100% Enlargement
  TYPE 4 VISUALISATION

Company: OPEN Drawn date: 25/06/2021 Rampion 2
WIND FARM Drawn by: TH Status Chk/Aprvd: SM File: 191397\_RMP2\_SLVIA\_PEIR\_VP\_v5

Viewpoint 21: Bignor Hill Rampion 2 Offshore Wind Farm Preliminary Environmental Information Report



Location grid reference: 498150 E 113182 N Paper size: 1027.7 x 297mm

Direction of view: 155° Corrected print image size: 1006.7 x 260mm

Horizontal field of view: 63.5° (planar projection)

Distance: 28.1km

Camera: Canon EOS 6D Lens: 50mm (Canon EF 50mm f/1.4) Camera height: 1.5m AGL Date and time: 05/09/2020 10:30

Development Parameters:
Rampion Offshore Wind Farm:
Rampion 2 Offshore Wind Farm:

75 turbines at 140m blade tip height

Figure produced to accord with the Landscape Institute's Technical Guidance Note 6/19: Visual Representation of Development Proposals.

© Crown copyright and database rights 2020 Ordnance Survey 0100031673.

100% Enlargement

TYPE 4 VISUALISATION

Company: OPEN Drawn date: 25/06/2021 191397\_RMP2\_SLVIA\_PEIR\_VP\_v5





Direction of view:

Horizontal field of view: 63.5° (planar projection) Principal distance: 812.5mm 28.1km

Paper size: Corrected print image size: 1006.7 x 260mm

1027.7 x 297mm

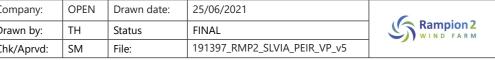
Canon EOS 6D Lens: 50mm (Canon EF 50mm f/1.4) Camera height: 1.5m AGL Date and time: 05/09/2020 10:30

Development Parameters: Rampion Offshore Wind Farm: Rampion 2 Offshore Wind Farm:

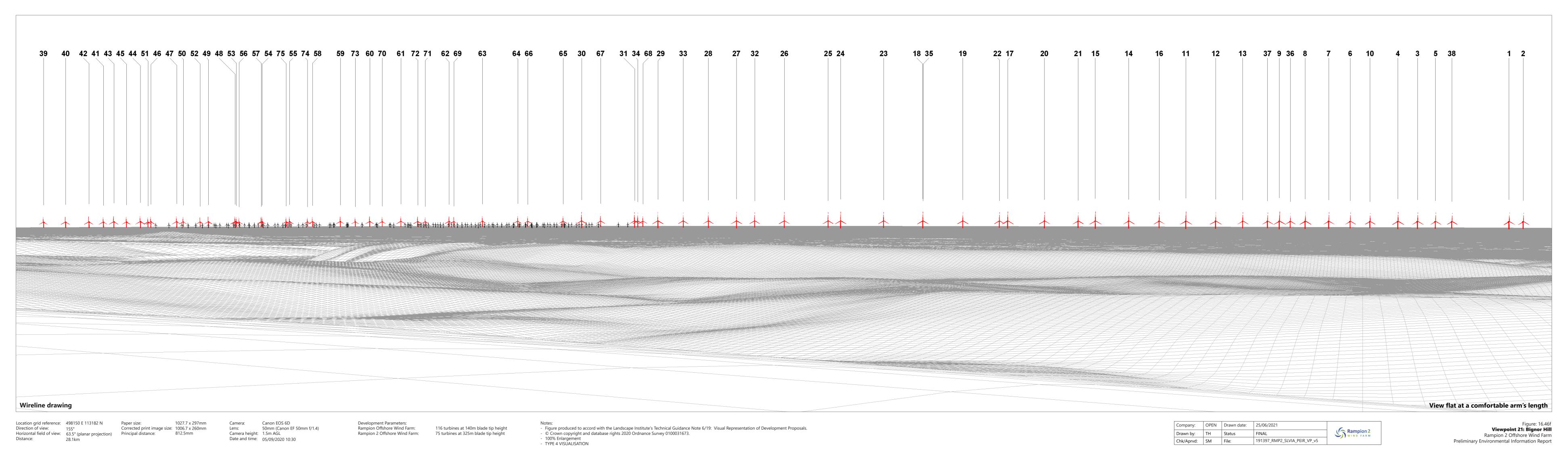
116 turbines at 140m blade tip height 75 turbines at 325m blade tip height

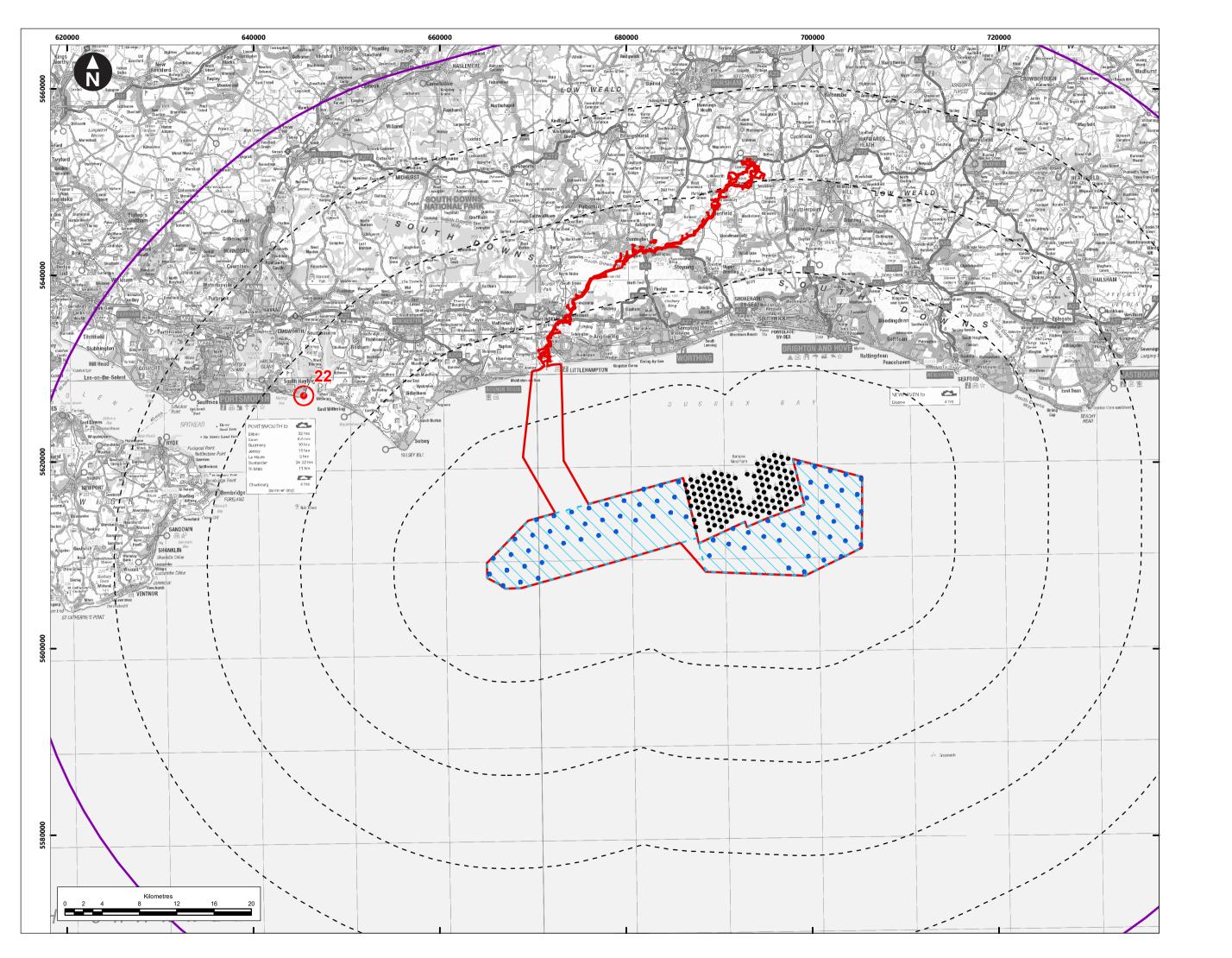
Figure produced to accord with the Landscape Institute's Technical Guidance Note 6/19: Visual Representation of Development Proposals.
 © Crown copyright and database rights 2020 Ordnance Survey 0100031673.

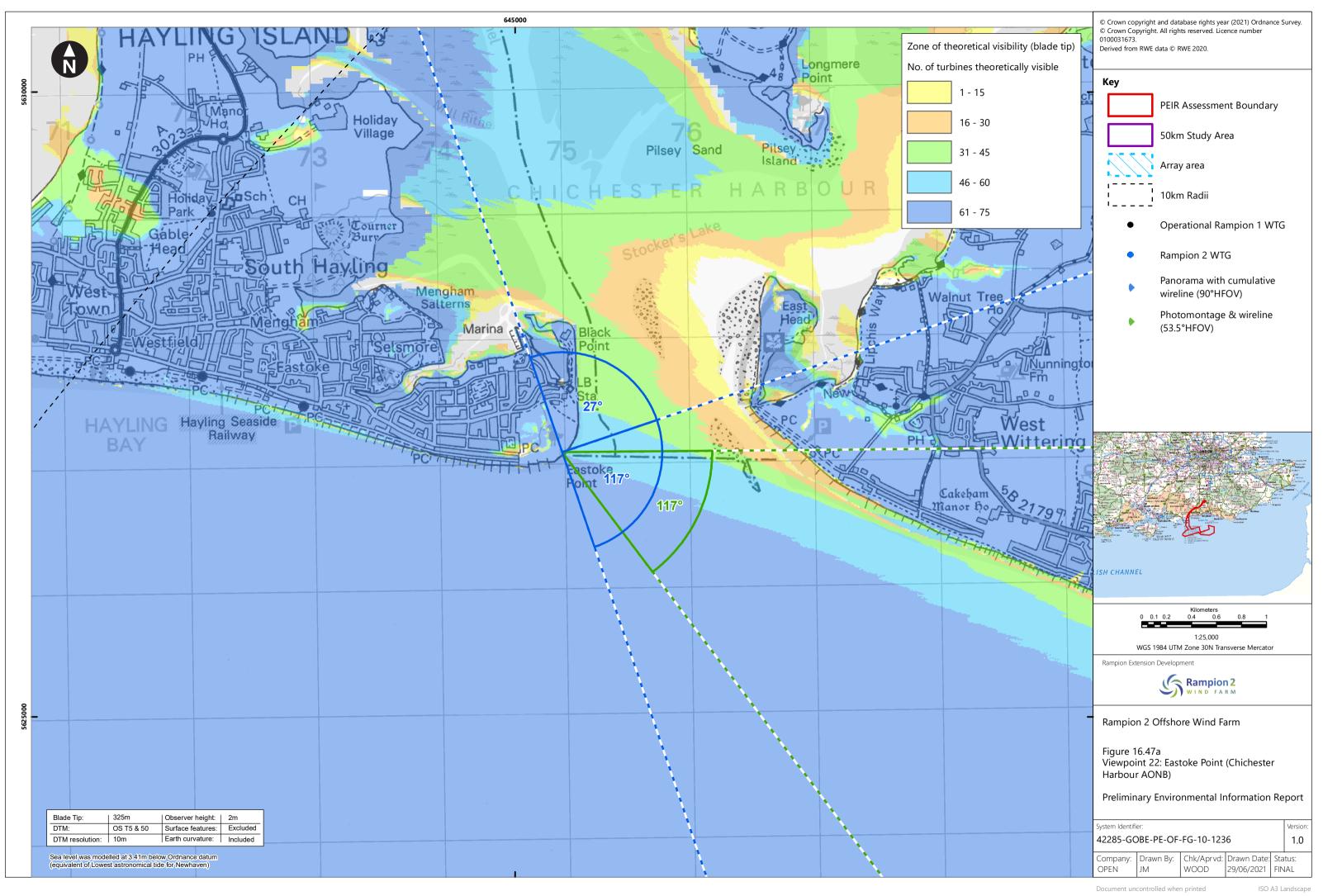
- 100% Enlargement - TYPE 4 VISUALISATION



Viewpoint 21: Bignor Hill Rampion 2 Offshore Wind Farm Preliminary Environmental Information Report









Wireline drawing

Location grid reference: 474977 E 98092 N Paper size: 841mm x 297mm (ha Direction of view: 27° Corrected print image size: 820mm x 130mm Principal distance: 522mm

841mm x 297mm (half A1) Camera: ee: 820mm x 130mm Lens:

1) Camera: Canon EOS 6D Lens: 50mm (Canon EF 50mm f/1.4) Camera height: 1.5m AGL Date and time: 06/09/2020 16:13

Development Parameters: Rampion Offshore Wind Farm: Rampion 2 Offshore Wind Farm:

116 turbines at 140m blade tip height 75 turbines at 325m blade tip height

- Figure produced to accord with the Landscape Institute's Technical Guidance Note 6/19: Visual Representation of Development Proposals.
  © Crown copyright and database rights 2020 Ordnance Survey 0100031673.
  100% Enlargement
  TYPE 4 VISUALISATION

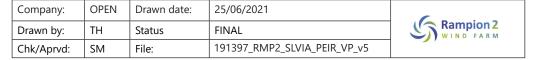



Figure: 16.47b

Viewpoint 22: Eastoke Point (Chichester Harbour AONB) Rampion 2 Offshore Wind Farm Preliminary Environmental Information Report





Horizontal field of view: 53.5° (planar projection)
Distance: 26.61km

Paper size: 841mm x 297mm (hall Corrected print image size: 820mm x 260mm
Principal distance: 812.5mm

841mm x 297mm (half A1) Camera:

Canon EOS 6D 50mm (Canon EF 50mm f/1.4) Lens: Camera height: 1.5m AGL Date and time: 06/09/2020 16:13

Development Parameters: Rampion Offshore Wind Farm: Rampion 2 Offshore Wind Farm:

116 turbines at 140m blade tip height 75 turbines at 325m blade tip height

Figure produced to accord with the Landscape Institute's Technical Guidance Note 6/19: Visual Representation of Development Proposals.
© Crown copyright and database rights 2020 Ordnance Survey 0100031673.
100% Enlargement
TYPE 4 VISUALISATION

Company: OPEN Drawn date: 25/06/2021 Chk/Aprvd: SM File: 191397\_RMP2\_SLVIA\_PEIR\_VP\_v5

Rampion 2
WIND FARM

Figure: 16.47d

Viewpoint 22: Eastoke Point (Chichester Harbour AONB)

Rampion 2 Offshore Wind Farm Preliminary Environmental Information Report



Location grid reference: 474977 E 98092 N Direction of view: 117° Direction of view: 117° Corrected print image size: 820mm x 260mm Horizontal field of view: 53.5° (planar projection)

Distance: 92.5% (planar projection)

Principal distance: 812.5mm 26.61km

Paper size:

841mm x 297mm (half A1) Camera:

Canon EOS 6D 50mm (Canon EF 50mm f/1.4) Lens: Camera height: 1.5m AGL Date and time: 06/09/2020 16:13

Development Parameters: Rampion Offshore Wind Farm: Rampion 2 Offshore Wind Farm:

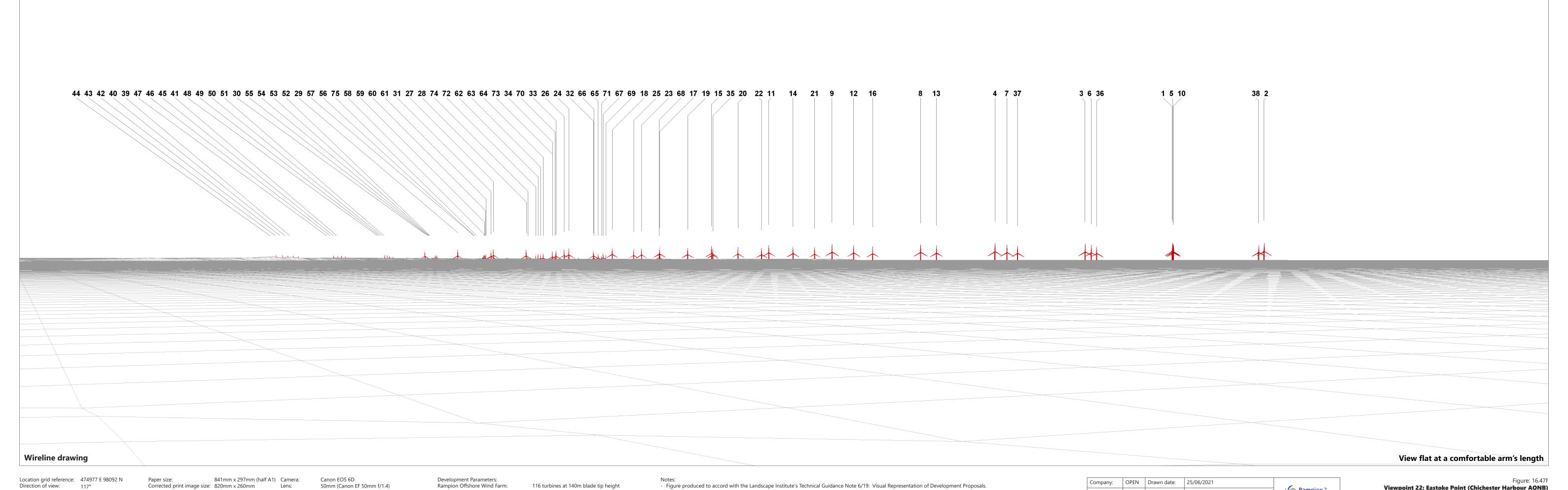
116 turbines at 140m blade tip height 75 turbines at 325m blade tip height

- Figure produced to accord with the Landscape Institute's Technical Guidance Note 6/19: Visual Representation of Development Proposals.
  © Crown copyright and database rights 2020 Ordnance Survey 0100031673.
  100% Enlargement
  TYPE 4 VISUALISATION

Company: OPEN Drawn date: 25/06/2021 Drawn by: TH Status Chk/Aprvd: SM File: 191397\_RMP2\_SLVIA\_PEIR\_VP\_v5

Rampion 2
WIND FARM

Figure: 16.47e **Viewpoint 22: Eastoke Point (Chichester Harbour AONB)** Rampion 2 Offshore Wind Farm Preliminary Environmental Information Report



Rampion Offshore Wind Farm: Rampion 2 Offshore Wind Farm: Horizontal field of view: 53.5° (planar projection) Principal distance: 812.5mm Camera height: 1.5m AGL 75 turbines at 325m blade tip height Date and time: 06/09/2020 16:13 26.61km

Lens:

50mm (Canon EF 50mm f/1.4)

Corrected print image size: 820mm x 260mm

Figure produced to accord with the Landscape Institute's Technical Guidance Note 6/19: Visual Representation of Development Proposals.
© Crown copyright and database rights 2020 Ordnance Survey 0100031673.
100% Enlargement
TYPE 4 VISUALISATION

116 turbines at 140m blade tip height

Company: OPEN Drawn date: 25/06/2021 Rampion 2
WIND FARM Chk/Aprvd: SM File: 191397\_RMP2\_SLVIA\_PEIR\_VP\_v5

**Viewpoint 22: Eastoke Point (Chichester Harbour AONB)** Rampion 2 Offshore Wind Farm Preliminary Environmental Information Report