

Document uncontrolled when printed

No Forechin Celle	Adrestar
Baseline photograph	
	Ran
Wireline drawing	
	Camera: Canon EOS 6D Development Parameters:

Distance: 17.3km


 Direction of view:
 181°
 Corrected print image size:
 820mm x 130mm


 Horizontal field of view:
 90° (cylindrical projection)
 Principal distance:
 522mm

Lens: 50mm (Canon EF 50mm f/1.4) Camera height: 1.5m AGL Date and time: 05/11/2020 09:48

Rampion Offshore Wind Farm: Rampion 2 Offshore Wind Farm:

116 turbines at 140m blade tip height 75 turbines at 325m blade tip height





Notes:

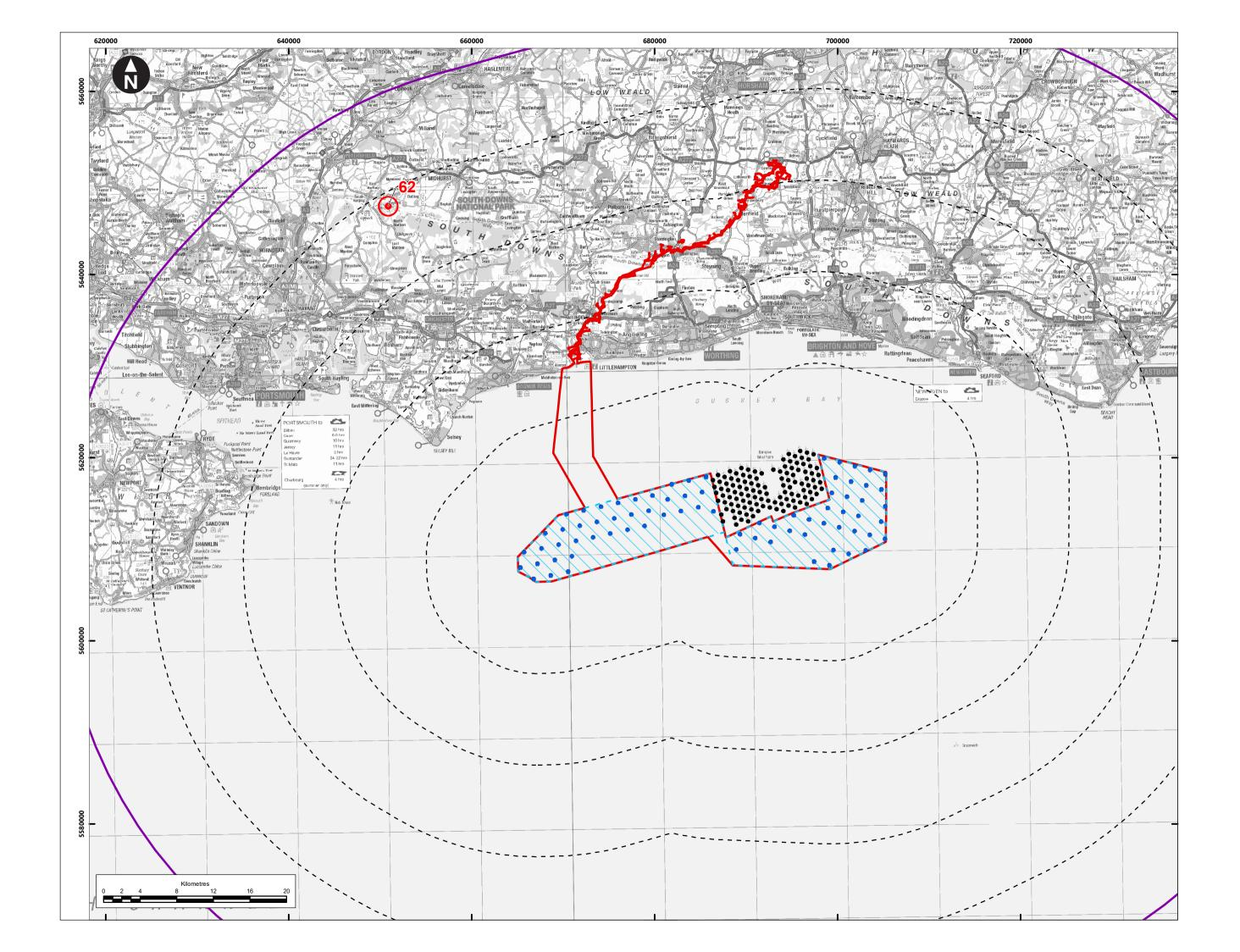
- Figure produced to accord with the Landscape Institute's Technical Guidance Note 6/19: Visual Representation of Development Proposals.
   © Crown copyright and database rights 2020 Ordnance Survey 0100031673.
   100% Enlargement
   TYPE 4 VISUALISATION

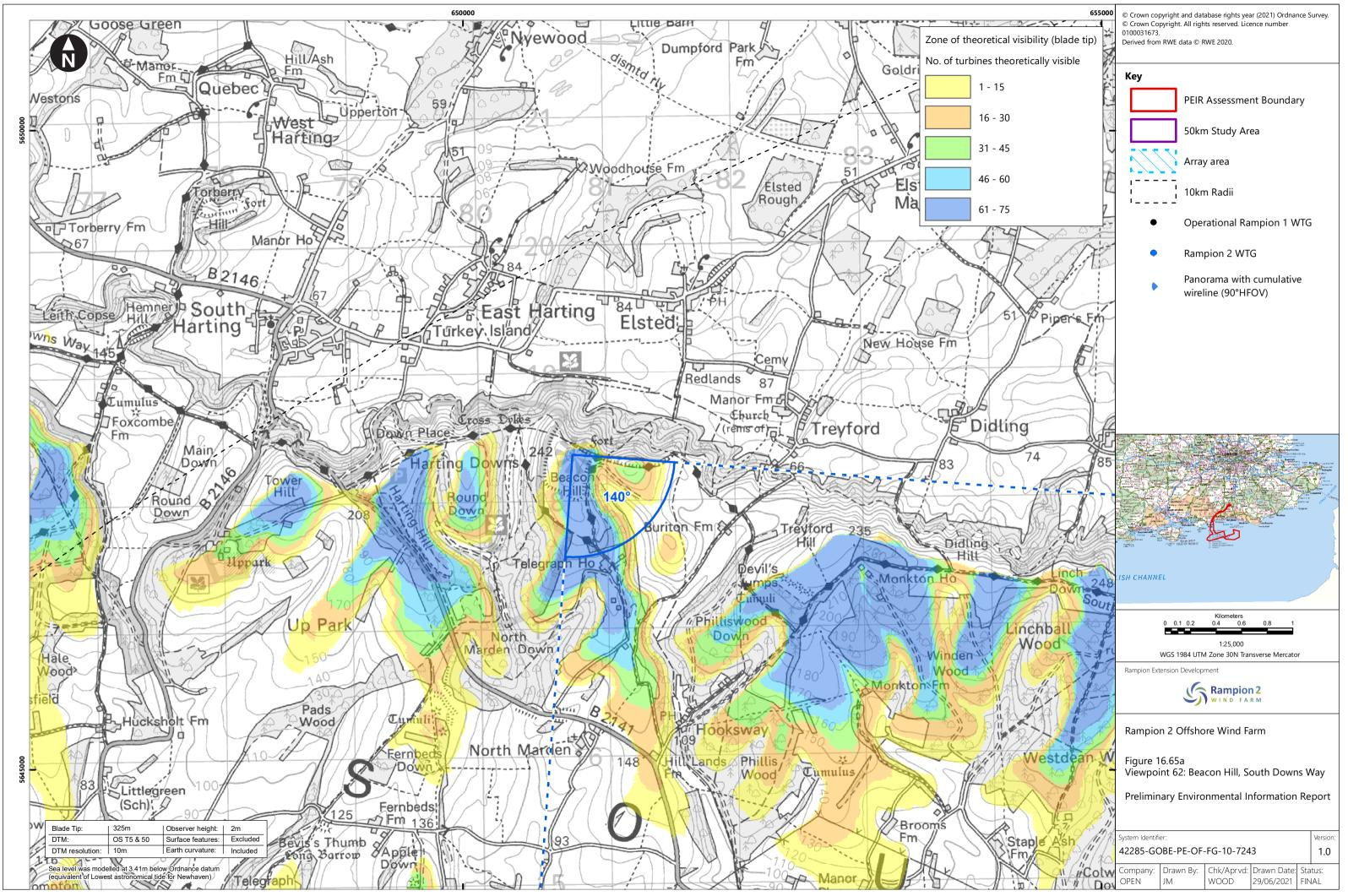
Company:	OPEN	Drawn date:
Drawn by:	TH	Status
Chk/Aprvd:	SM	File:

25/06/2021 FINAL 191397\_RMP2\_SLVIA\_PEIR\_VP\_v5




Figure: 16.64b Viewpoint 61: A27 near Lancing College Rampion 2 Offshore Wind Farm Preliminary Environmental Information Report





Document uncontrolled when printed



Location grid reference:480732 E 118358 NPaper size:841mm x 297mm (halDirection of view:140°Corrected print image size:820mm x 130mmHorizontal field of view:90° (cylindrical projection)Principal distance:522mmDistance:38.5km522mm522mm

841mm x 297mm (half A1) Camera:

Canon EOS 6D 50mm (Canon EF 50mm f/1.4) Lens: Camera height: 1.5m AGL Date and time: 04/11/2020 14:36

Development Parameters: Rampion Offshore Wind Farm: Rampion 2 Offshore Wind Farm:

116 turbines at 140m blade tip height 75 turbines at 325m blade tip height

	and the second secon
	the
	the state of the second st

## Notes:

	Notes.
nt	- Figure produced to accord with the Landscape Institute's Technical Guidance Note 6/19: Visual Representation of Development Proposals.
:	<ul> <li>© Crown copyright and database rights 2020 Ordnance Survey 0100031673.</li> </ul>

100% Enlargement
TYPE 4 VISUALISATION

[	Company:	OPEN	Drawn date:
	Drawn by:	TH	Status
	Chk/Aprvd:	SM	File:

25/06/2021 FINAL 191397\_RMP2\_SLVIA\_PEIR\_VP\_v5



Figure: 16.65b Viewpoint 62: Beacon Hill, South Downs Way Rampion 2 Offshore Wind Farm Preliminary Environmental Information Report