



## Volume 3, Chapter 18 Socio-economics Figures



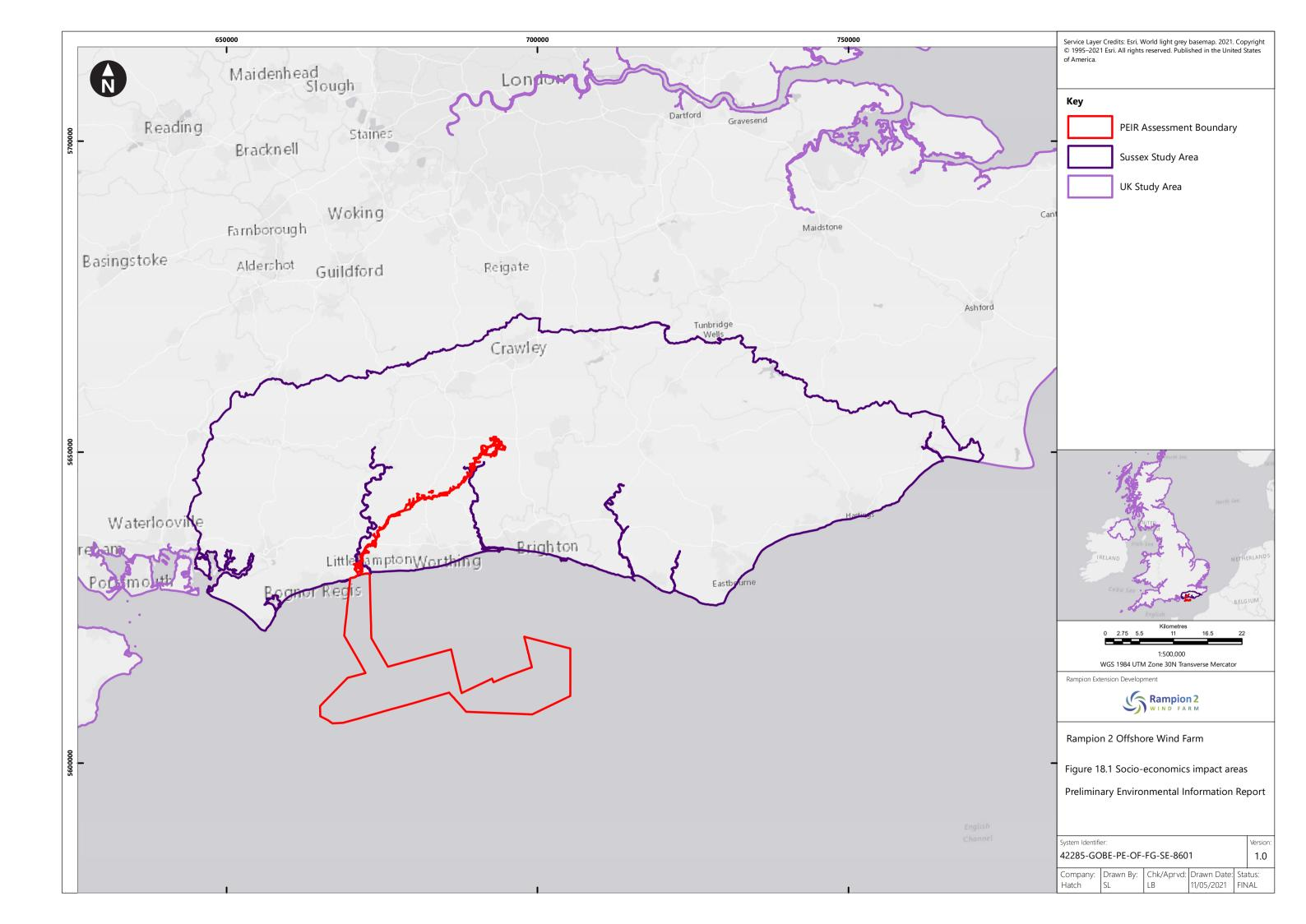


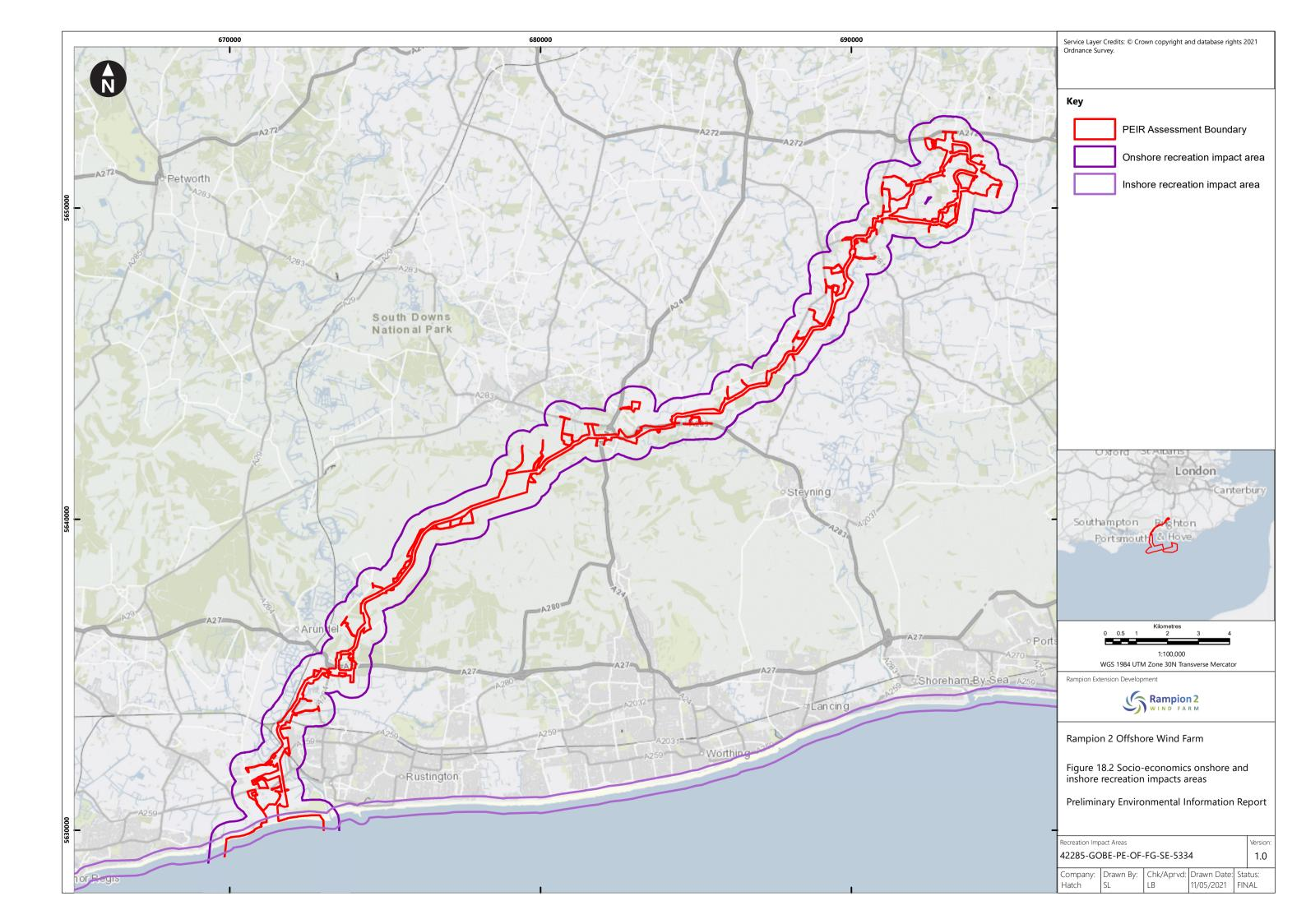
NOOD

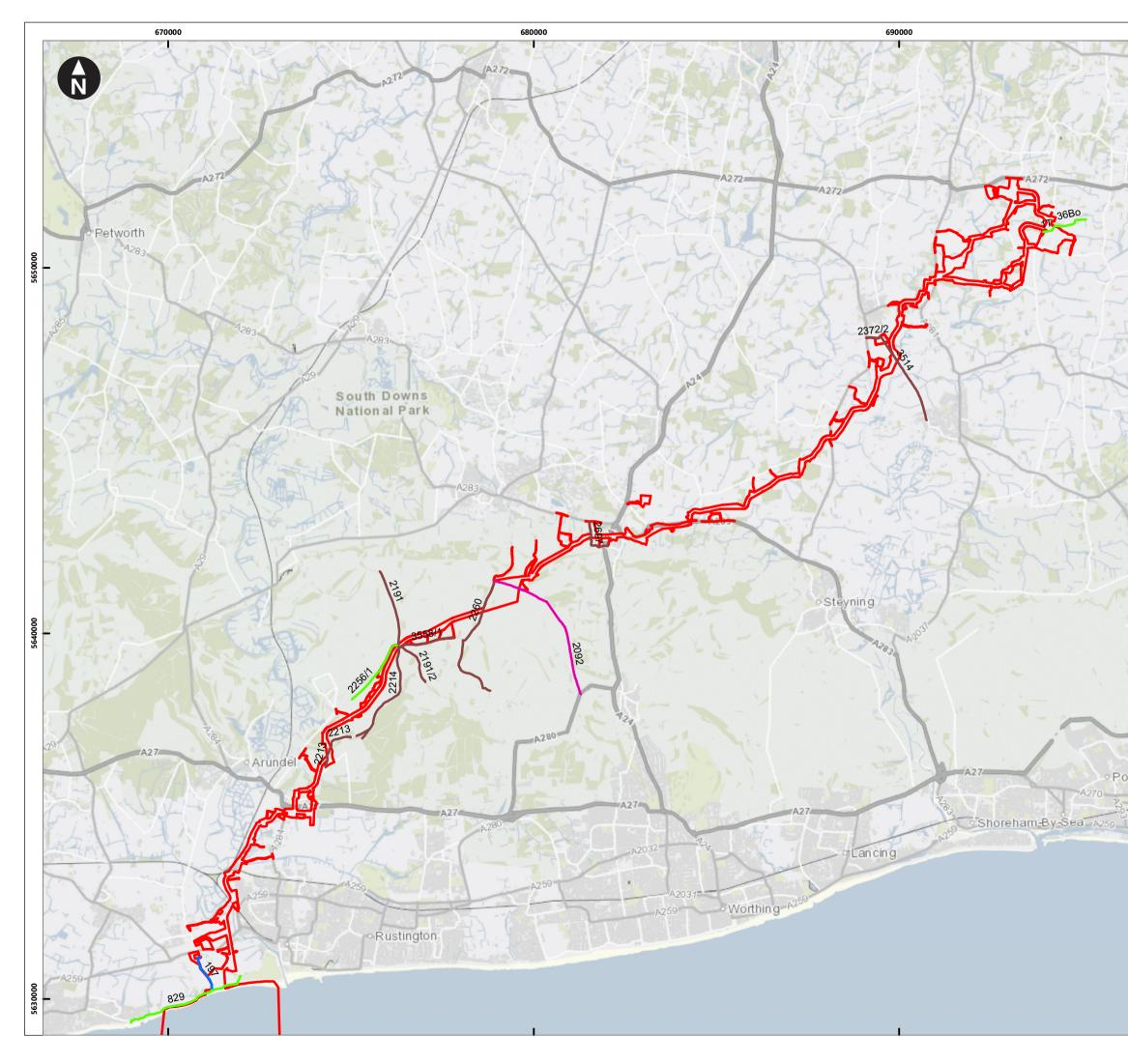
## Contents

Figure 18.1 Socio -economics impact area
Figure 18.2 Socio-economics onshore and inshore recreation impacts areas
Figure 18.3 Public right of way receptors of medium and high sensitivity
Figure 18.4 Washington village green receptors located within the PEIR Assessment Boundary.









Service Layer Credits: OS Opendata:  $\hfill {\ensuremath{\mathbb C}}$  Crown copyright and database rights 2021 Ordnance Survey. West Sussex County Council 2021 Public right of way iMap. Key PEIR Assessment Boundary Type of public right of way Bridleway Byway Footpath Restricted byway London Canterbury Southampton Brighton Portsmouth & Hove D Kilometres 2 0 05 1 1:100,000 WGS 1984 UTM Zone 30N Transverse Mercator Portslade-By Rampion Extension Development Rampion 2 Rampion 2 Offshore Wind Farm Figure 18.3 Public right of way receptors of medium and high sensitivity. Preliminary Environmental Information Report System Identifier: Version: 42285-GOBE-PE-OF-FG-SE-8775 1.0 Drawn By: Chk/Aprvd: Drawn Date: Status: Company:

Hatch

SI

LB

29/06/2021 FINAL

