



Indicative locations of the onshore elements of the Proposed Development

construction

Extent of onshore cable corridor visible during construction

Extent of onshore cable corridor partially visible / screened during construction

© Crown copyright. All rights reserved. Licence number AL100001776.

Extent of temporary construction compound partially visible / screened during construction Extent of horizontal directional drill compound (HDD) partially visible / screened during

Company: WOOD Drawn By: BRYCC Chk/Aprvd: SINHR Drawn Date: 25/53/2021 Status:

FINAL


Figure 19.66a **South Downs Way: Sequential** Assessment

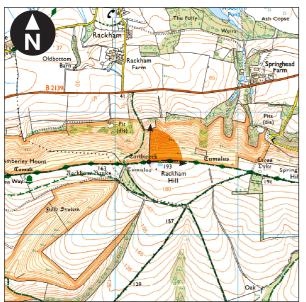
Rampion 2 Offshore Wind Farm

Preliminary Environmental Information Report

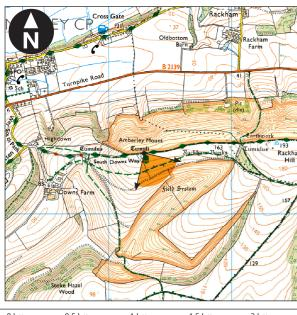















Indicative locations of the onshore elements of the Proposed Development Extent of onshore cable corridor visible during construction Extent of onshore cable corridor partially visible / screened during construction

Extent of temporary construction compound partially visible / screened during construction

Company: WOOD Drawn By: BRYCC Chk/Aprvd: SINHR Drawn Date: 25/53/2021 Status: FINAL

Figure 19.66b **South Downs Way: Sequential** Assessment

Rampion 2 Offshore Wind Farm

Preliminary Environmental Information Report



© Crown copyright. All rights reserved. Licence number AL100001776.

